Appendix A - Road Rehabilitation Locations



Fig.1-Roland Road between West Limit and Maple Street



Fig.2-Roland Road between Maple Street and Balfour Street




Fig.3-Roland Road between Balfour Street and Cream Street




Fig.4-Roland Road between Cream Street and Centre Street




Fig.5-Centre Street between Sixteen Road and Roland Road